United States Department of the Interior Heritage Conservation and Recreation Service

### National Register of Historic Places Inventory—Nomination Form

See instructions in *How to Complete National Register Forms* Type all entries—complete applicable sections

### 1. Name

historic Hampton Hall

and/or common

### 2. Location

street & number Mississippi Highway 61 South

city, town Woodville

state Mississippi

# 3. Classification

Category	Ownership	Status	Present Use	
district	public	X occupied	agriculture	museum
X_building(s)	_X_ private	unoccupied	commercial	park
structure	both	work in progress	educational	<u>X</u> private residence
site	<b>Public Acquisition</b>	Accessible	entertainment	religious
object	in process	yes: restricted	government	scientific
	being considered	yes: unrestricted	industrial	transportation

vicinity of

county

28

code

congressional district

Wilkinson

## 4. Owner of Property

name Mr. and Mrs.	David Clay Bramlette III		
street & number Mississi	ppi Highway 61 South		
city, town Woodville	vicinity of	state	Mississippi
5. Location	of Legal Description		
courthouse, registry of deeds	Office of the Chancery Clerk s, etc. Wilkinson County Courthouse		
street & number	Courthouse Square		
city, town	Woodville	state	Mississippi
6. Represen	tation in Existing Surveys		
title Statewide Survey	of Historic Sites has this property been deter	nined eleg	ible? <u>X</u> yes no
date 1973	federal	_X_ state	county local
depository for survey record	s Mississippi Department of Archives and	History	
city, town Jackson		state	Mississippi

For HCRS use only received date entered

not for publication

code

157

Fourth

## 7. Description

#### Condition

X excellent	deteriorated
good	ruins
fair	unexposed

iorated Check one iorated unaltered X\_\_\_\_\_altered posed Check one X original site moved date

#### Describe the present and original (if known) physical appearance

Hampton Hall is a wood-frame two-and-one-half-story residence on Mississippi Highway 61 in Woodville. It is situated atop a knoll and surrounded by an extensive informal garden notable for a variety of flowering shrubs and moss-hung live oak trees. The facade of the house is divided into five bays, the center three of which lie behind a monumental portico of Doric columns supporting a simple entablature and massive pediment. The entrance, executed in the Federal style, is composed of a single eight-panel door, side lights with decorative muntins, and a semicircular fanlight transom. The doorway treatment is repeated at the balcony level. Symmetrically spaced windows are double hung, with twelve-over-twelve glazing.

The interior of the house is based on the center-hall double-pile plan. The hall is divided by a partition wall having a doorway similar to that of the exterior doorways. From the front portion of the hall a graceful elliptical spiral staircase ascends to the second and attic floors. At the rear of the house a gallery has been enclosed and a kitchen wing added.

Located near the southwest corner of the house is a one-story brick carriage house. Northwest of the house is a small family cemetery.

### 8. Significance

Period	Areas of SignificanceC			
prehistoric	archeology-prehistoric	community planning	X landscape architectu	re religion
1400-1499	archeology-historic	conservation	law	science
1500-1599	agriculture	economics	literature	sculpture
1600-1699	X architecture	education	military	social/
1700-1799	art	engineering	music	humanitarian
<u>X</u> 1800–1899	commerce	exploration/settlement	t philosophy	theater
1900-	communications	industry	politics/government	
		invention		other (specify)
	×			

#### **Specific dates**

#### **Builder/Architect**

#### Statement of Significance (in one paragraph)

Hampton Hall, located on Mississippi Highway 61 in Woodville, is an imposing two-and-onehalf-story plantation house surrounded by an informal garden. The house is important for its excellent state of preservation and its integrity of setting, and as an illustration of the combination of Federal and Greek Revival styles employed in early-nineteenthcentury Mississippi. Although a builder and exact date of construction for Hampton Hall cannot be determined, some indication of age is provided by a gutter box, dated 1832, at the northwest corner of the house. A date of ca. 1825, however, could be ascribed to the house based upon the known construction dates of other area houses possessing similar Federal features.

Little is known of the early owners of Hampton Hall and no record has yet been found to explain the origin of the name of the structure. Prior to 1820 the land upon which the house sits was owned by John Brown, who in that year sold the property to Hugh Connell, whose grave is among those in a small cemetery northwest of the house. The subsequent owner, Susan Davis, purchased the property from Connell's estate in 1847. Her deed to the property mentions a "dwelling house and burying ground." In 1849 the property was purchased by Daniel Hoard, reputedly the chief engineer of the West Feliciana Railroad and earlier an engineer of the Erie Canal. At his death, in 1869, the property passed to his widow, Verona Regular, and at her death, in 1875, to her niece, Joanna McManus. In 1909 Joanna McManus conveyed the property to her three daughters, one of whom, Blanche McManus Mansfield, was to become a noted European illustrator and author of children's books. In 1902 Mrs. Mansfield was chosen to design and decorate the prayer book and alter cloths used at the coronation of King Edward VII. At Hampton Hall she is known to have decorated the walls of the parlor with murals. Unfortunately, no trace of her work there remains.

In 1947, after having been leased to a succession of tenants, Hampton Hall was sold by the estate of the last surviving McManus daughter to Maxwell Bramlette, who undertook a complete restoration of the house. In 1976 the house was conveyed to the present owners, Mr. and Mrs. David Clay Bramlette III.

# ajor Bibliographical References

9.

"Blanche McManus-Southern Woman Who Has Won International Fame as an Artist," <u>Commercial</u> <u>Appeal</u>, Sept. 10, 1922.

Deed abstract of Hampton Hall property, compiled 1948 by H. C. Leake.

10 Accaucab	ical Data	n da na jan kana kana kana kana kana kana k		
10. Geograph				
Acreage of nominated property	9.5 acres			
Quadrangle name <u>Woodvil</u>	e, Miss.		Quadrangle sca	ale <u>1:62,500</u>
UMT References				
A 115 6 612 91510 Zone Easting N	3 <u> 4   4   1   1   5   0</u> orthing	B	Easting North	thing
c	11111	D	Liliilii	lilii -
E		F		
G		н		
Verbal boundary description	and justification			
"The residence known as described as follows:	Hampton Hall, to	gether with the	tract upon which	h it is situate,
List all states and counties	for properties overla	pping state or cou	nty boundaries	
state	code	county		code
state	code	county		code
11. Form Prep	ared By			
<mark>organization</mark> Mississippi De History		ives and date	((01) 05/ 5	
street & number P. O. Box	. 5/1	tele	phone (601) 354-7	7320
city or town Jackson		stat	e Mississippi	i 39205
12. State Hist	oric Prese	ervation O	officer Cert	tification
The evaluated significance of thi	s property within the st	ate is:		
national	state	Xlocal		
As the designated State Historic 665), I hereby nominate this prop according to the criteria and pro	erty for inclusion in the	e National Register ar	nd certify that it has been	en evaluated
State Historic Preservation Offic	er signature	har R. In	Unand	
title State Historic Pres	ervation Officer		date Marc	ch 25, 1980
For HCRS use only I hereby certify that this pr	operty is included in th	e National Register		
1			date	ales and
Keeper of the National Registe	<b>r</b>		date	
Chief of Registration	the second se			
	NORMED TO BE THE OWNER OF THE DESCRIPTION OF THE DE			BITHER AND AND A CONTRACTOR AND A CONTRACTOR AND A CONTRACT AND A CONTRACT AND A CONTRACT AND A CONTRACT AND A

FHR-8-300A (11/78)

> UNITED STATES DEPARTMENT OF THE INTERIOR HERITAGE CONSERVATION AND RECREATION SERVICE

### NATIONAL REGISTER OF HISTORIC PLACES INVENTORY -- NOMINATION FORM

FOR HCRS USE ONLY RECEIVED DATE ENTERED

1

2

#### CONTINUATION SHEET

ITEM NUMBER 10 PAGE

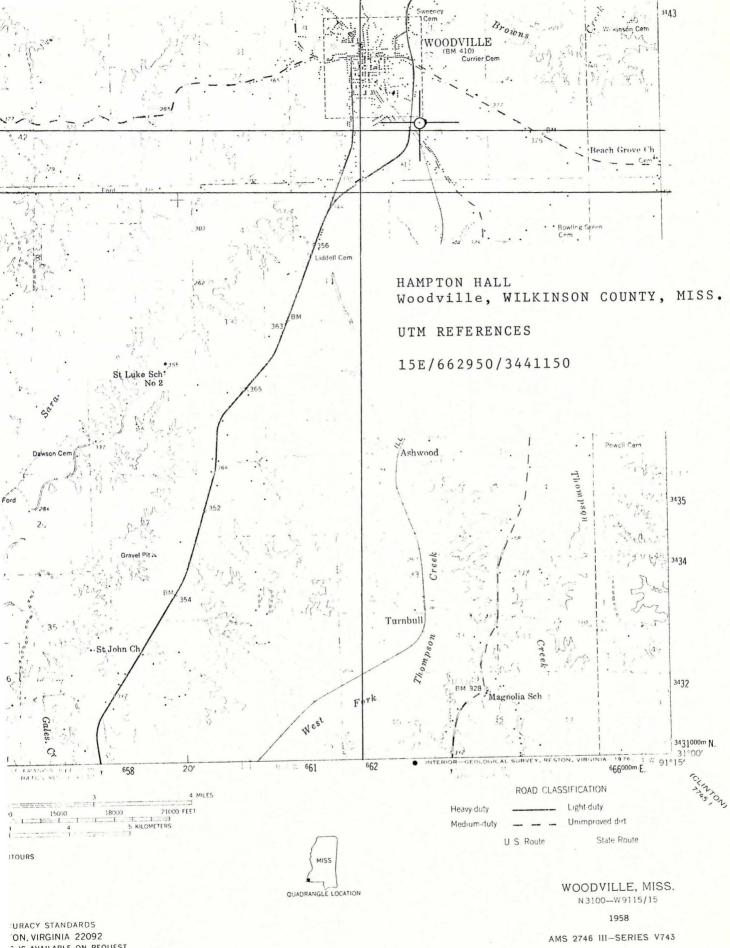
10 - GEOGRAPHICAL DATA (Verbal Boundary Description and Justification)

Said tract is a portion of Section 39, Township 2 North, Range 2 West, and is that portion of Hampton Hall Plantation bounded on the South by a fence running east and west and which said fence is the southern boundary of the grove about the residence; bounded on the West by U.S. Highway 61; bounded on the North by lands of Elizabeth Walker. The eastern boundary is a line which commences on the northerly boundary of the herein described tract, being the line between Hampton Hall Plantation and lands of Elizabeth Walker, at a point on said line which is \_\_\_\_\_\_ feet in distance east of the Northwest Corner of the herein described tract. From said point of beginning of the east line, run thence in a southerly direction parallel to U.S. Highway 61 to a point where said line intersects an extension of the fence which forms the southerly boundary of the herein described tract."

850' [] CEMETERY HWY 61 Main Hse D Carriage Hse 1040 6 N terry of 60 . A . North

HAMPTON	HALL	-
WOODVILLE, MISSISSIFFI	WILKINGON	<i>co.</i> ,


• ] •



3 IS AVAILABLE ON REQUEST




```
View from the southeast, the front (south-
west) elevation
Hampton Hall
Woodville, Mississippi
Norman Chronister, Mississippi Department
of Archives and History
December, 1979
Photo No. 1
```



View from the southeast, carriage house near southwest of house Hampton Hall Woodville, Mississippi Norman Chronister, Mississippi Department of Archives and History December, 1979 Photo No. 2



#### Hampton Hall Wilkinson Co.



#### Hampton Hall Wilkinson Co.





#### Hampton Hall Wilkinson Co.