Form No. 10-300 REV. (9/77)

UNITED STATES DEPARTMENT OF THE INTERIOR NATIONAL PARK SERVICE

NATIONAL REGISTER OF HISTORIC PLACES INVENTORY -- NOMINATION FORM

PH	06	,97	796
FOR NPS U	SEONLY		
DECENTED	FEB 2	2 1979	
RECEIVED		JUN I	2 980
DATE ENTE	RED		

SEE INSTRUCTIONS IN *HOW TO COMPLETE NATIONAL REGISTER FORMS* TYPE ALL ENTRIES -- COMPLETE APPLICABLE SECTIONS

NAME				
HISTORIC				
Brandon Hall				
Brandon Hall				
LOCATION	NE	I destruction	xx 11.5 61	
STREET&NUMBER Brandon Hall	 Graduate and the second se second second sec			
CITY, TOWN			CONGRESSIONAL DISTR	IICT
Washington STATE	<u>X</u>	VICINITY OF	Fourth	CODE
Mississippi		28	Adams	1
CLASSIFICA	ATION			
CATEGORY	OWNERSHIP	STATUS	PRES	ENT USE
DISTRICT	PUBLIC	XOCCUPIED	AGRICULTURE	MUSEUM
_XBUILDING(S)		UNOCCUPIED	COMMERCIAL	PARK
		WORK IN PROGRESS	EDUCATIONAL	X_PRIVATE RESIDEN
SITE	PUBLIC ACQUISITION	ACCESSIBLE	ENTERTAINMENT	RELIGIOUS
OBJECT			GOVERNMENT	SCIENTIFIC
	BEING CONSIDERED	YES: UNRESTRICTED NO	INDUSTRIAL MILITARY	TRANSPORTATION OTHER:
MAME Mr. and Mrs. STREET & NUMBER Brandon Hall	Raymond St. Germaine			-
CITY, TOWN			STATE	
Washington	<u> </u>	VICINITY OF	Mississipp	i 39190
LOCATION	OF LEGAL DESCR	IPTION		
COURTHOUSE, REGISTRY OF DEEDS, E	Office of the ^{TC.} Adams County C	-		
STREET & NUMBER	Courthouse Squ	are		
CITY, TOWN			STATE	
	Natchez		Mississipp	i 39120
REPRESEN	FATION IN EXIST	ING SURVEYS		
ΤΪΤLE	Statewide Survey of	Historic Sites		
DATE	May 28, 1973		X_STATECOUNTYLOCAL	
DEPOSITORY FOR SURVEY RECORDS	Mississippi Departme			**************************************
CITY, TOWN	Jackson		STATE	
	JUCKOUI		Mississipp	i 39205

7 DESCRIPTION

CON	DITION	CHECK ONE	CHECK	DNE
XEXCELLENT GOOD FAIR	DETERIORATED RUINS UNEXPOSED	UNALTERED XALTERED	<u>X</u> ORIGINAL MOVED	SITE DATE

DESCRIBE THE PRESENT AND ORIGINAL (IF KNOWN) PHYSICAL APPEARANCE

Located in a parklike setting east of the Natchez Trace Parkway northeast of Washington, Mississippi, Brandon Hall is a large two-story Greek Revival residence. Constructed in 1856, the house is frame above a brick foundation, and is covered by a tall pyramidal roof. A U-shaped Ionic colonnade forms a lower gallery along front and side elevations and is superimposed on the facade by a Corinthian colonnade modeled on the Temple of the Winds. A cast-iron railing with a lyre motif runs between the columns, except where gracefully flared steps descend to the ground. The facade (or north elevation) is a five-bay composition with a center entrance placed behind a handsome Ionic frontispiece with columns and antae supporting a full entablature. A similar frontispiece of the Corinthian order frames the doorway of the upper gallery, with additional access to both galleries provided by jib doors below the double-hung six-over-six windows. Where protection from inclement weather is provided by the galleries, scored stucco-on-lath is used instead of the lesselegant clapboarding, which sheathes the exterior elsewhere.

The interior of Brandon Hall is arranged in a triple-pile plan with an expansive central hall (eighteen by sixty-two feet) flanked by double parlors and a dining room on the west and by three large chambers opposite. Modern bathrooms and a kitchen have been installed in the cabinets, which were created apparently in the nineteenth century by enclosing the end bays of the one-story rear gallery, the center portion of which retains its original blinds and lattice, a testament to the protection from the elements provided by the gallery. Of the several varieties of Greek Revival trim used to decorate the interior, the most elaborate scheme is reserved for the central hall and double parlors, where window and door surrounds are symmetrically molded with corner blocks, and the plaster entablatures and centerpieces host a wide variety of Grecian motifs, such as water leaf, egg-and-dart, palm, honeysuckle, and acanthus. Black marble mantels are designed with pilasters supporting uncarved friezes and shelves. Less ambitious trim is used in the dining room and library, where pilastered mantels are wood, cornices have the simple Tuscan profile, and window and door surrounds are typical battered-and-eared architraves, which rise slightly on axes to suggest pediments. Like dining rooms at many other substantial houses of the area, the dining room at Brandon Hall was equipped with a punkah, now missing, which hung from a U-shaped iron bracket anchored to the ceiling through a pair of cast-plaster centerpieces. Other less public rooms, such as the six bedrooms upstairs, have little ornamental plaster and are trimmed only with simple door and window architraves.

FHR-8-300A (11/78) UNITED STATES DEPARTMENT OF THE INTERIOR HERITAGE CONSERVATION AND RECREATION SERVICE

CONTINUATION SHEET

NATIONAL REGISTER OF HISTORIC PLACES INVENTORY -- NOMINATION FORM

FOR I	HCRS	USE	ONLY
RECE	IVED	APR	3 0 1980
DATE	ENTE	RED	12

ITEM NUMBER 7 PAGE 1

Of the three outbuildings shownon the USGS map, only one survives. To the southwest of the main house is a one-story frame outbuilding with gabled roof. This building appears to be original to Brandon Hall but has been altered by later additions. To the south and slightly east is a one-story brick garage building with gabled roof. A portion of this building (the northernmost half) is possibly the original kitchen. This outbuilding does not show up on the USGS map.

8 SIGNIFICANCE

PERIOD	AR	EAS OF SIGNIFICANCE CH	IECK AND JUSTIFY BELOW	.,
PREHISTORIC	ARCHEOLOGY-PREHISTORIC	COMMUNITY PLANNING	LANDSCAPE ARCHITECTURE	RELIGION
1400-1499	ARCHEOLOGY-HISTORIC	CONSERVATION	LAW	SCIENCE
1500-1599	AGRICULTURE	ECONOMICS	LITERATURE	SCULPTURE
1600-1699	XARCHITECTURE	EDUCATION	MILITARY	SOCIAL/HUMANITARIAN
1700-1799	ART	ENGINEERING	MUSIC	THEATER
<u>X</u> 1800-1899		EXPLORATION/SETTLEMENT	PHILOSOPHY	TRANSPORTATION
1900-	COMMUNICATIONS	INDUSTRY INVENTION	POLITICS/GOVERNMENT	OTHER (SPECIFY)
SPECIFIC DAT	ES 1056	BUILDER/ARCH	HITECT	

STATEMENT OF SIGNIFICANCE

1856

Brandon Hall is perhaps the grandest of the extant antebellum plantation houses of Adams County, Mississippi, where most mansions were built as townhouses or suburban villas for Natchez planters whose plantations were across the Mississippi River in Louisiana or upriver in the Mississippi Delta. The house gains further significance as the most outstanding frame mansion in the county and as the residence of the Brandon family, original members of the county cotton aristocracy.

Brandon Hall was built by Gerard Brandon and his wife, Charlotte Smith Brandon (Biographical and Historical Memoirs of Mississippi [Chicago: The Goodspeed Publishing Co., 1891], II, 817). Documentary (Ibid.) and stylistic evidence place the date of construction at 1856. The frame construction and vernacular use of Grecian motifs combine to make the house more typical of the mansions of neighboring Jefferson and Claiborne counties than of the brick mansions of Adams County. Gerard Brandon was the son of Gov. Gerard Chittoque Brandon, who was born in Adams County in 1788 and served as Mississippi's first native-born governor (1825-1832). The Brandons were among the leading families of Adams County, an area in which leadership changed little from 1788 to 1860. After the deaths of Gerard Brandon and his wife in the 1870s (Ibid.), the house became the residence of principally Aaron Stanton and his wife, Elizabeth, Gerard Brandon's daughter. (Aaron Stanton was the son of David Stanton, who added the ca. 1850 wing to the Elms, a National Register of Historic Places property.) The house remained in the possession of Brandon descendants until 1914, when it was lost because of a mortgage foreclosure (Adams Co., Miss., Deed Book 4E:118). In 1970, Brandon Hall was purchased by Mr. and Mrs. Raymond St. Germaine, who have restored the house.

9 MAJOR BIBLIOGRAPHICAL REFERENCES

Adams Co., Miss. Chancery Clerk. Deed Book 4E.

Allen, William C. Inspection of Brandon Hall, Adams Co., Miss., November, 1978.

<u>Biographical and Historical Memoirs of Mississippi</u>. 2 vols. Chicago: The Goodspeed Publishing Company, 1891.

10 GEOGRAPHICAL DATA

ACREAGE OF NOMINATED PROPERTY 40.18 acres

UTM NOT VERIFIED ACREAGE NOT VERIFIED

QUADRANGLE NAME Washington, Miss.	QUADRANGLE SCALE 1:24000
A[1,5] [6]6,5]9,5,5] [3,4]9,9[2,2,5] ZONE EASTING NORTHING C[1,5] [6]6,5[5,3,0] [3,4]9,8[4,8,5]	B 1,5 6 6 5 9 5 5 3,4 9 8 4 8 5 ZONE EASTING NORTHING D 1,5 6 6 5 5 2 5 3,4 9 9 2 3 0
GLILLLLLLLLL	

VERBAL BOUNDARY DESCRIPTION

Beginning at a concrete monument stamped monument No. 21 NPS on the southerly right-of-way of Natchez Trace Parkway Project 3-W, being on the northerly boundary of the herein

 LIST ALL STATES AND COUNTIES FOR PROPERTIES OVERLAPPING STATE OR COUNTY BOUNDARIES

 STATE
 CODE
 COUNTY
 CODE

 STATE
 CODE
 COUNTY
 CODE

11 FORM PREPARED BY

NAME/TITLE William C. Allen, author of physical description

Hary Marren Hitter			
ORGANIZATION	DATE		
Private consultants	December 13, 1978		
STREET & NUMBER	TELEPHONE		
506 High Street 601-442-9786			
CITY OR TOWN	STATE		
Natchez	Mississippi 39120		

12 STATE HISTORIC PRESERVATION OFFICER CERTIFICATION

THE EVALUATED SIGNIFICANCE OF THIS PROPERTY WITHIN THE STATE IS:

NATIONAL	STATE X	LOCAL
----------	---------	-------


As the designated State Historic Preservation Officer for the National Historic Preservation Act of 1966 (Public Law 89-665), I hereby nominate this property for inclusion in the National Register and certify that it has been evaluated according to the criteria and procedures set forth by the National Park Service.

STATE HISTORIC PRESERVATION OFFICER SIGNATURE Char R. Inilliand			
TITLE	State Historic Preservation Officer	DATE	February 14, 1979
12.	CERTIFY THAT THIS PROPERTY IS INCLUDED IN THE NATION	NAL REGISTER DATE	6/12/80
ATTEST:	PER OF THE NATIONAL REGISTER	DATE	6/8/80
CHIE	T OF RECISTRATION		

FHR-8-300A (11/78) UNITED STATES DEPARTMENT OF THE INTERIOR HERITAGE CONSERVATION AND RECREATION SERVICE

CONTINUATION SHEET


NATIONAL REGISTER OF HISTORIC PLACES INVENTORY -- NOMINATION FORM



ITEM NUMBER 8 PAGE 1

Brandon Hall's approximately forty acres are important in maintaining the historical landscape of the property. The house is set in a parklike environment that stretches from the Natchez Trace Parkway to United States Highway 61. Large vistas extend from all sides of the house, and much old plant material remains. UNITED STATES DEPARTMENT OF THE INTERIOR NATIONAL PARK SERVICE

NATIONAL REGISTER OF HISTORIC PLACES INVENTORY -- NOMINATION FORM



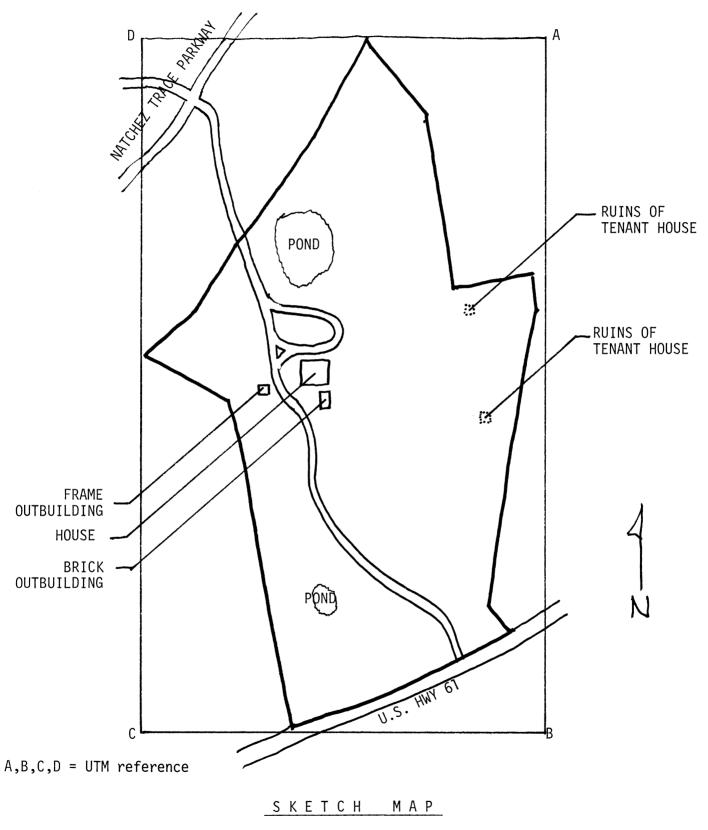
1

CONTINUATION SHEET

ITEM NUMBER 10 PAGE

10 - GEOGRAPHICAL DATA

described property; thence in a southwesterly direction, along the southerly right of way of Natchez Trace Parkway Project 3-W, S33° 55' W a distance of 900.0 feet to concrete monument No. 20; thence S 45° 15' W a distance of 170.0 feet to concrete monument No. 20-A, being the northwest corner of the herein described property; thence in a southeasterly direction, along an old fence line, S 49° 45' E a distance of 312.0 feet; thence S 08° 30' E a distance of 415.6 feet; thence S 02° 00' E a distance of 735.2 feet to the northerly right-of-way of U. S. Highway 61 North; thence in an easterly direction along the arc of a curve, along the northerly right-of-way of U. S. Highway 61, a distance of 261.7 feet to the end of said curve; thence in a northeasterly direction along the northerly right-of-way of U. S. Highway 61 N 66° 00' E a distance of 550.0 feet to the southeastern corner of the herein described property, said point being the southwest corner of the Lumm Property, as shown on map and plat recorded in Deed Book 5-E, pages 265 and 267, of the Deed Records of Adams County, Mississippi; thence in a northeasterly, southwesterly, and northeasterly direction along the westerly boundary of the Lumm Property, said line being the easterly boundary of the herein described property; N 35° 15' W for a distance of 170 feet; thence N 28° 15' E for a distance of 346.0 feet; thence N 12° 30' E for a distance of 372.0 feet; thence N 04° 25' E for a distance of 594.0 feet; thence S 75° 30' W for a distance of 275.0 feet; thence N 06° 45' W for a distance of 529.0 feet; thence N 38° 30' W for a distance of 376.0 feet; to the right-of-way of Natchez Trace Parkway Project 3W, said point being the northeast corner of the herein described property; thence in a southwesterly direction, along the southerly right-of-way of that Natchez Trace Parkway Project 3-W S 24° 55' W for a distance of 220.0 feet to the point of beginning, containing 40.18 acres.



Brandon Hall vic. Washington, Adams Co., Mississippi



BRANDON HALL

Washington, Adams County, Mississippi From the northwest, the front (north) elevation. Photo 1 of 5

FEB 2 2 19/9

JUN 2 1980



BRANDON HALL

Washington, Adams County, Mississippi From the southwest, the rear (south) elevation. Photo 2 of 5

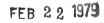
FFB 2 2 1979

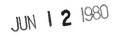
IN 2 980



BRANDON HALL

Washington, Adams County, Mississippi From the north, the central hall. Photo 3 of 5







BRANDON HALL Adams County, Mississippi JUN | 2 1980

- Mary W. Miller--1979
- From the northeast, the facade and conduct northern elevations of the one-story, frame outbuilding.
- Photo 4 of 5



BRANDON HALL Adams County, Mississippi JUN 1 2 1980

Mary W. Miller--1979

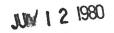
From the northwest, the western elevation of the brick outbuilding that has been converted to garage use.

Photo 5 of 5



BRANDON HALL Adams County, Mississippi

Mary W. Miller--1979



JUL 7 1980

- From the northwest, the western elevation of the brick outbuilding that has been converted to garage use.
- Photo 5 of 5



BRANDON HALL Adams County, Mississippi

Mary W. Miller--1979

From the northeast, the facade and northern elevations of the one-story, frame outbuilding.

7 1980

JUL

Photo 4 of 5