Form No. 10-300 REV. (9/77)

CHEFT UNITED STATES DEPAR RIOR

NATIONAL PARK SERVICE

NATIONAL REGISTER OF HISTORIC PLACES **INVENTORY -- NOMINATION FORM**

7418 OR NPS USE ONLY

FEB 1 4 1979

DATE ENTERED

RECEIVED

MAR 28 1979

SEE INSTRUCTIONS IN HOW TO COMPLETE NATIONAL REGISTER FORMS TYPE ALL ENTRIES -- COMPLETE APPLICABLE SECTIONS

NAME				
HISTORIC	Cedar Grove Place			
AND/OR COMMON	The Cedars			
LOCATION	N MS 553			
STREET & NUMBER	Mississippi Highway		NOT FOR PUBLICATION	
CITY, TOWN	ch Hill		CONGRESSIONAL DISTR	RICT
STATE	issippi	VICINITY OF CODE 28	<u>Fourth</u> county Jefferson	code 63
CLASSIFIC			an a	
CATEGORY	OWNERSHIP	STATUS	PRES AGRICULTURE	ENT USE
_XBUILDING(S) STRUCTURE SITE OBJECT	X PRIVATE BOTH PUBLIC ACQUISITION IN PROCESS BEING CONSIDERED	UNOCCUPIED WORK IN PROGRESS ACCESSIBLE YES: RESTRICTED YES: UNRESTRICTED NO	COMMERCIAL EDUCATIONAL ENTERTAINMENT GOVERNMENT INDUSTRIAL MILITARY	PARK X private residenci
	F PROPERTY e S. Hamilton			V
STREET & NUMBER The Ce	edars, Mississippi Higl	nway 553		· · · · · · · · · · · · · · · · · · ·
CITY, TOWN Church	n Hill		state Mississipp:	i 39055
LOCATION	N OF LEGAL DESCR	RIPTION		
- COURTHOUSE, REGISTRY OF DEEDS	Office of the Cha SETC. Jefferson County	•		
STREET & NUMBER	P.O. Box 145			
CITY, TOWN	Fayette		state Mississippi	39069
REPRESEN	NTATION IN EXIST	ING SURVEYS		
TITLE Statewi	ide Survey of Historic	Sites		
DATE 1977		FEDERAL	XSTATECOUNTYLOCA	
DEPOSITORY FOR SURVEY RECORDS	Mississippi Depar	tment of Archives	and History	
CITY, TOWN	Jackson		STATE Mississippi	39205

7' DESCRIPTION

CONDITIO	N	CHECK ONE	CHECK O	NE
EXCELLENT Ϫ_GOOD FAIR	DETERIORATED RUINS UNEXPOSED	UNALTERED XALTERED	XORIGINALS	SITE DATE

DESCRIBE THE PRESENT AND ORIGINAL (IF KNOWN) PHYSICAL APPEARANCE

Cedar Grove Place is situated on a 120-acre tract along Mississippi Highway 553 in Church Hill. The picturesque landscape of the property includes cedar, live oak, pear, and pecan trees in rolling fields located along the highway and the curved drive to the house. A gable-roof stable, now deteriorated, is located two hundred feet northeast of the house.

The frame dwelling consists of a two-and-a-half-story gable-roof Greek Revival front section adjoining a one-story gable-roof rear section typical in form of a late-Federal farmhouse. The facade (east elevation) of the front section is defined by a double-tiered undercut gallery set with fluted Doric columns on square bases. A prominent entablature is embellished with a modillioned cornice and a paneled pedimented parapet. The exterior wall of the five-bay facade is set in rusticated siding and punctuated by twelve-light jib windows with cornices. Frontispieces on first and second floors are framed with paneled pilasters and Doric columns set in antis. The two-bay north and south elevations of the front section feature a Palladian window in each gable end. The one-story rear section is joined to the front section by the enclosure of a shed-roof porch along the former facade (east elevation) of the rear section. The porch, set with square columns, also wraps around north and south elevations of the new section and is partially enclosed on the north side. The five-bay rear or west elevation features twelve-over-twelvelight windows and a central entrance with side lights and transom.

The single-pile center-hall plan of the front section is varied with the addition of a cross hall formed from the enclosed porch of the rear section, with a double-run stair rising from the south side of the cross hall to the second-floor center hall. Woodwork features on the first floor include sliding doors, door and window architraves enriched with crossettes, and mantelpieces with Greek Doric columns supporting an entablature and shelf. The parlor (north room) has gilt window cornices, and the parlor, hall, and dining room (south room) have plaster ceiling cornices and centerpieces. Each of the two chambers on the second floor has a marbilized mantelpiece with paneled pilasters. A double-run stair on the west side of the second-floor center hall leads to the attic. The rear section contains four rooms with a center hall. Doors and windows are trimmed in the Greek Revival style with symmetrical architraves with corner blocks. Mantelpieces are pilastered in the two east rooms and columned in the two west rooms.



PERIOD	ERIOD AREAS OF SIGNIFICANCE CHECK AND JUSTIFY BELOW				
PREHISTORIC	ARCHEOLOGY-PREHISTORIC	COMMUNITY PLANNING	LANDSCAPE ARCHITECTURE	RELIGION	
1400-1499	ARCHEOLOGY-HISTORIC	CONSERVATION		SCIENCE	
1500-1599	AGRICULTURE	ECONOMICS		SCULPTURE	
1600-1699	XARCHITECTURE	EDUCATION	MILITARY	SOCIAL/HUMANITARIAN	
1700-1799	ART	ENGINEERING	MUSIC	THEATER	
<u>.</u> ¥1800-1899	COMMERCE	EXPLORATION/SETTLEMENT	PHILOSOPHY	TRANSPORTATION	
<u>_1900-</u>	COMMUNICATIONS	INDUSTRY	POLITICS/GOVERNMENT	OTHER (SPECIFY)	
		INVENTION			
SPECIFIC DATES ca. 1830, ca. 1855 BUILDER/ARCHITECT					

STATEMENT OF SIGNIFICANCE

Cedar Grove Place reflects a transition from a small-scale vernacular farmhouse to a classically inspired Greek Revival form and provides an explicit representation of the stylistic evolution that occurred in Mississippi between 1820 and 1860. The house also attests to the increasing prosperity of the Church Hill area in the period before the Civil War. The property has acquired additional significance during the twentieth century as the residence of author Josephine Balfour Payne from 1938 to 1972, and as the residence of actor George Hamilton since 1978.

Cedar Grove Place was originally one of several parcels of land in a 1,087-acre tract known as Plains Plantation and owned by Joseph Dunbar, an attorney from Church Hill (Jefferson Co., Miss., Deed Book F:312). Said to have been constructed by Col. James Gillam Wood for his daughter Mary Louisa Shields (Rosa Johnston Miller, geneological sketch of the James Gillam Wood family, Statewide Survey of Historic Sites, Oak Grove, Jefferson County, Mississippi Department of Archives and History, Jackson), the one-story farmhouse was built ca. 1830 and a porch was added ca. 1840. David Hunt, one of the founders of Oakland College (1830) and a wealthy landowner and planter of the region, acquired Plains Plantation in 1846 (Deed Book F:780). He sold the entire tract in 1854 to Benjamin D. Beavin (Deed Book I:21), who owned the house for nineteen years and was responsible for the construction of the front section ca. 1855, described in a later deed transaction as the "new upright part of house" (Deed Book 00:92). After Beavin's death, in 1873, the 120-acre parcel called Cedar Grove Place and described as a portion of Plains Plantation was sold to Adaline N. Balch of Church Hill (Deed Book BB:163).

In 1938 Cedar Grove Place was purchased by Earl W. and Josephine Balfour Payne (Deed Book 4-I:210). Josephine Payne wrote children's stories, for which her daughter Joan drew illustrations. Mother and daughter collaborated on the publication of <u>The</u> <u>Little Green Island</u> (1942), <u>Once There Was Olga</u> (1944), <u>The Last Giant</u> (1947), all published by Putnam, and <u>The Stable That Stayed</u> (1952) and <u>The Journey of Josiah Tall-</u> <u>tatters</u> (1953), both published by Ariel Books. Josephine Balfour Payne sold Cedar Grove Place to Jane A. Warren in 1972 (Deed Book 5-Q:72).

Architecturally, the front section of Cedar Grove Place is a fine essay in the Greek Revival style, with frontispieces and doors trimmed in the manner of Lafever (<u>The Beauties</u> of <u>Modern Architecture</u> [New York: De Capo Press, 1968], pls. 6, 14). Further, the juxtaposing of the academically inspired Greek Revival front section with the less formal farmhouse provides a striking contrast and an appealing sense of historical continuity in the property. The architectural significance of the house is enhanced by its setting, with fruit trees, cedars, and oaks defining the boundaries of the property along State Highway 553 and providing a dramatic screen for the surrounding fields.

9 MAJOR BIBLIOGRAPHICAL REFERENCES


Biographical and Historical Memoirs of Mississippi. 2 vols. Chicago: Goodspeed Publishing Company, 1891.

Flowers, Paul. "Mother and Daughter Team." Commercial Appeal, Aug. 14, 1977.

Image: Construction of the second of the	••••••••••••••••••••••••••••••••••••••			
ONADRANCLE MARE Fayette OVADRANCLE SCALE 1:6250 OUT REFERENCES Alision Scale 1:6250 Alision Control and the scale of	10GEOGRAPHICAL D			
UDADRAMALE SAME DUADRAMALE SAME UDADRAMALE SAME DUADRAMALE SAME A [1,5] [6]6,5]9,110 [3,5]0,9]6,100 ZONG FEASTING NORTHING C [1,5] [6]6,5]9,17,5 [3,5]0,8]9,7,5 P [1,5] [6]6,5]9,17,5 [3,5]0,8]9,7,5 P [1,5] [6]6,7]9,17,9 [3,5]0,9]6,100 C [1,5] [6]6,5]9,17,5 [3,5]0,8]9,7,5 P [1,5] [6]6,7]9,17,9 [3,5]0,9]6,100 C [1,5] [7]7,07 [7]7,07 M [2,5] [6]6,7]9,17 [7]7,07 C [1,5] [7]7,07 [7]79 STATE C [2] C [2] M [2,7]70 [3,6]7,100 [7]70,7 M [2,7]71 [3,6]7,17 [3,6]7,17 D [2,7]71 [3,6]7,7 </th <th>ACREAGE OF NOMINATED PROPERT</th> <th>ry <u>120</u></th> <th></th> <th></th>	ACREAGE OF NOMINATED PROPERT	ry <u>120</u>		
Airs [6]6.3[9:110] 3.5[0:9]6:1.0] Birs [6]6.7[0:2:5] 3.5[0:9]6:0.0] ZONE EASTING NORTHING ZONE EASTING C[1:5] [6]6.5[8]7.5] 3.5[0:8[9]7.5] 0 [1:5] [6]6.0 C[1:5] [6]6.5[8]7.5] 3.5[0:8[9]7.5] 0 [1:5] [6]6.000 E[] III		zette		QUADRANGLE SCALE 1:6250
VERBAL BOUNDARY DESCRIPTION "The following described tract and parcel of land with all buildings and improvements thereon lying, situate and being in the County of Jefferson, in the State UST ALL STATES AND COUNTIES FOR PROPERTIES OVERLAPPING STATE OR COUNTY BOUNDARIES STATE CODE STATE CODE STATE CODE STATE CODE STATE CODE STATE CODE STATE OPTENDATION OPTENDATION DATE MAME / TITLE DATE MARE / TITLE DATE DATE DATE MAME / TITLE DATE DATE DATE DATE DATE DATE DATE DATE	A 1 5 6 6 5 9 1 0 ZONE EASTING	NORTHING	ZONE EAST	ING NORTHING
VERBAL BOUNDARY DESCRIPTION "The following described tract and parcel of land with all buildings and improvements thereon lying, situate and being in the County of Jefferson, in the State UST ALL STATES AND COUNTIES FOR PROPERTIES OVERLAPPING STATE OR COUNTY BOUNDARIES STATE CODE STATE CODE STATE CODE STATE CODE STATE CODE STATE CODE STATE OPTENDATION OPTENDATION DATE MAME / TITLE DATE MARE / TITLE DATE DATE DATE MAME / TITLE DATE DATE DATE DATE DATE DATE DATE DATE			FL	
ments thereon lying, situate and being in the County of Jefferson, in the State LIST ALL STATES AND COUNTIES FOR PROPERTIES OVERLAPPING STATE OR COUNTY BOUNDARIES STATE CODE STATE CODE STATE CODE CODE COUNTY CODE CODE STATE CODE CODE COUNTY CODE COUNTY CODE CODE STATE CODE CODE COUNTY CODE COUNTY CODE CODE STATE CODE CODE COUNTY CODE CODE STATE Jack A. Gold, Architectural Historian P.O. Dox 571 COTSTATE STATE HISTORIC PRESERVATION OFFICER CERTIFICATIO	GLI LIL	PTION	н	
STATE CODE COUNTY CODE STATE CODE COUNTY CODE STATE CODE COUNTY CODE STATE CODE COUNTY CODE STATE CODE COUNTY CODE STATE CODE COUNTY CODE STATE CODE COUNTY CODE STATE CODE COUNTY CODE STATE CODE COUNTY CODE STATE CODE COUNTY CODE STATE CODE COUNTY CODE STATE ANUMER DATE DATE P.O. BOX 571 COTOCON STATE STATE NUMER STATE GOTASISTIC Jackson STATE Mississispipi 39205 STATE HISTORIC PRESERVATION OFFICER SIGNATURE STATE Mational Construction of the National Register and certify that it has been evaluated according to the citteria and procedures set forth by the National Register and certify that it has been evaluated according to the citteria and procedures set forth by the National Register and certify that it has been evaluated according to the citteria and procedures set forth by the National Register and certify that it has been evaluated according to the citteria and procedures set forth by the National Register and certify that it has b	ments thereon lying	, situate and being	g in the County	of Jefferson, in the State
STATE CODE COUNTY CODE 11 FORM PREPARED BY NAME / TITLE Jack A. Gold, Architectural Historian ORGANIZATION DATE Mississippi Department of Archives and History January, 1979 STREET & NUMBER TELEPHONE P.O. Box 571 601-354-7326 CITY OR TOWN STATE Jackson STATE Mississippi 39205 STATE HISTORIC PRESERVATION OFFICER CERTIFICATION Mississippi 39205 STATE HISTORIC PRESERVATION OFFICER CERTIFICATION Mississippi 39205 STATE HISTORIC PRESERVATION OFFICER CERTIFICATION Mississippi 39205 STATE HISTORIC PRESERVATION OFFICER SIGNIFICANCE OF THIS PROPERTY WITHIN THE STATE IS: NATIONAL STATE LOCAL As the designated State Historic Preservation Officer for the National Historic Preservation Act of 1966 (Public Law 89-665).1 hereby nominate this property for inclusion in the National Register and certify that it has been evaluated according to the criteria and procedures set forth by the National Park Service. STATE HISTORIC PRESErvation Officer DATE February 9, 1979 FOR MPS USE ONLY Intelestoric Preservation Officer DATE February 9, 1979 FOR MPS USE ONLY Intere	LIST ALL STATES AND (COUNTIES FOR PROPERTIN	S OVERLAPPING SI	ATE OR COUNTY BOUNDARIES
11 FORM PREPARED BY NAME / TITLE Jack A. Gold, Architectural Historian ORGANIZATION Mississippi Department of Archives and History January, 1979 STREET & NUMBER P.O. Box 571 GO1-354-7326 CITY OR TOWN Jackson Mississippi 39205 12 STATE HISTORIC PRESERVATION OFFICER CERTIFICATION THE EVALUATED SIGNIFICANCE OF THIS PROPERTY WITHIN THE STATE IS: NATIONAL STATE As the designated State Historic Preservation Officer for the National Historic Preservation Act of 1966 (Public Law 89-665).1 hereby nominate this property for inclusion in the National Register and certify that it has been evaluated according to the criteria and procedures set forth by the National Park Service. STATE HISTORIC PRESErvation Officer Signature DATE TITLE State Historic Preservation Officer DATE February 9, 1979 FOR NPS USE ONLY DATE IHEREBY CERTIFY THAT THIS PROPERTY IS INCLUDED IN THE NATIONAL REGISTER Matte 3 2 4 7 9 KEEPH OF THAT THIS PROPERTY IS INCLUDED IN THE NATIONAL REGISTER Matte 3 2 4 7 9	STATE	CODE	COUNTY	CODE
NAME / TITLE Jack A. Gold, Architectural Historian ORGANIZATION DATE Mississippi Department of Archives and History January, 1979 STREET & NUMBER TELEPHONE P.O. Box 571 601-354-7326 CITY OR TOWN STATE Jackson STATE Jackson STATE STATE HISTORIC PRESERVATION OFFICER CERTIFICATION THE EVALUATED SIGNIFICANCE OF THIS PROPERTY WITHIN THE STATE IS: NATIONAL STATE As the designated State Historic Preservation Officer for the National Historic Preservation Act of 1966 (Public Law 89-665).1 hereby nominate this property for inclusion in the National Register and certify that it has been evaluated according to the criteria and procedures set forth by the National Park Service. STATE HISTORIC PRESERVATION OFFICER SIGNATURE DATE February 9, 1979 For NPS USE ONLY I HEREBY CERTIFY THAT THIS PROPERTY IS INCLUDED IN THE NATIONAL REGISTER Jumary 1000 Jamary 1000 I HEREBY CERTIFY THAT THIS PROPERTY IS INCLUDED IN THE NATIONAL REGISTER Jumary 1000 Jamary 1000 I HEREBY CERTIFY THAT THIS PROPERTY IS INCLUDED IN THE NATIONAL REGISTER Jumary 1000 Jamary 1000 I HEREBY OF THE THAT THIS PROPERTY IS IN	STATE	CODE	COUNTY	CODE
CITY OR TOWN Jackson STATE Mississippi 39205 STATE HISTORIC PRESERVATION OFFICER CERTIFICATION THE EVALUATED SIGNIFICANCE OF THIS PROPERTY WITHIN THE STATE IS: NATIONAL STATE As the designated State Historic Preservation Officer for the National Historic Preservation Act of 1966 (Public Law 89-665), 1 hereby nominate this property for inclusion in the National Register and certify that it has been evaluated according to the criteria and procedures set forth by the National Park Service. STATE HISTORIC PRESERVATION OFFICER SIGNATURE DATE TITLE State Historic Preservation Officer DATE February 9, 1979 FOR NPS USE ONLY IHEREBY CERTIFY THAT THIS PROPERTY IS INCLUDED IN THE NATIONAL REGISTER Mate 3:24,79 Mate 3:24,79 Mate 3:24,79	ORGANIZATION Mississippi Departme STREET & NUMBER		History	January, 1979 TELEPHONE
12 STATE HISTORIC PRESERVATION OFFICER CERTIFICATION THE EVALUATED SIGNIFICANCE OF THIS PROPERTY WITHIN THE STATE IS: NATIONAL	P.O. Box 571		,,	01-354-7326 state
THE EVALUATED SIGNIFICANCE OF THIS PROPERTY WITHIN THE STATE IS: NATIONAL	Jackson		ed i viente de las	Mississippi 39205
As the designated State Historic Preservation Officer for the National Historic Preservation Act of 1966 (Public Law 89-665), I hereby nominate this property for inclusion in the National Register and certify that it has been evaluated according to the criteria and procedures set forth by the National Park Service. STATE HISTORIC PRESERVATION OFFICER SIGNATURE CLAR A. Hilling TITLE State Historic Preservation Officer DATE February 9, 1979 FOR NPS USE ONLY I HEREBY CERTIFY THAT THIS PROPERTY IS INCLUDED IN THE NATIONAL REGISTER MATE 3:227.9 CHAR A. HISTORIC PRESERVATION AL REGISTER				
hereby nominate this property for inclusion in the National Register and certify that it has been evaluated according to the criteria and procedures set forth by the National Park Service. STATE HISTORIC PRESERVATION OFFICER SIGNATURE Image: Constraint of the constraint of the criteria and procedures set forth by the National Park Service. TITLE State Historic Preservation Officer DATE FOR NPS USE ONLY I HEREBY CERTIFY THAT THIS PROPERTY IS INCLUDED IN THE NATIONAL REGISTER I HEREBY CERTIFY THAT THIS PROPERTY IS INCLUDED IN THE NATIONAL REGISTER I HEREBY OF THE NATIONAL REGISTER.	NATIONAL	STATE		
TITLE DATE State Historic Preservation Officer DATE FOR NPS USE ONLY I HEREBY CERTIFY THAT THIS PROPERTY IS INCLUDED IN THE NATIONAL REGISTER I HEREBY CERTIFY THAT THIS PROPERTY IS INCLUDED IN THE NATIONAL REGISTER DATE J J KEEPER OF, THE NATIONAL REGISTER DATE	hereby nominate this property for i criteria and procedures set forth by	nclusion in the National Re the National Park Service.	gister and certify tha	t it has been evaluated according to the
State Historic Preservation Officer February 9, 1979 FOR NPS USE ONLY I HEREBY CERTIFY THAT THIS PROPERTY IS INCLUDED IN THE NATIONAL REGISTER Junction of the national register DATE 3.2P.79 KEEPER OF THE NATIONAL REGISTER				· · · · · · · · · · · · · · · · · · ·
KEEPER OF THE NATIONAL REGISTER.	State Historic FOR NPS USE ONLY			GISTER
CHILE OF RECISTRATION		REGISTER.	()	a lan lan
	- CHILE OF RECISTRATION	ignas		UAIE 9/27/77

UNITED STATES DEPARTMENT OF THE INTERIOR NATIONAL PARK SERVICE

NATIONAL REGISTER OF HISTORIC PLACES INVENTORY -- NOMINATION FORM



CONTINUATION SHEET 1

ITEM NUMBER 9 & 10 PAGE 1

- 9. Major Bibliographical References (cont'd)
- Gold, Jack A., architectural historian with the Mississippi Department of Archives and History, Jackson. Inspection of Cedar Grove Place, Jefferson Co., Miss., Nov. 25, 1978.
- Jefferson County, Miss. Chancery Clerk. Deed Books F, I, BB, OO, Y, 4-I, 5-Q, 5-W, 5-X, 6-A.
- Lafever, Minard. <u>The Beauties of Modern Architecture</u>. Reprint. New York: DeCapo Press, 1968.
- Miller, Rosa Johnston. Geneological sketch of the James Gillam Wood family. Mississippi Department of Archives and History, Jackson. Statewide Survey of Historic Sites. Jefferson Co. Oak Grove.
- Mississippi Department of Archives and History, Jackson. Subject File. Church Hill.

. Josephine Balfour Payne.

10. Verbal Boundary Description (cont'd)


of Mississippi, to-wit:

All that certain tract and parcel of land formerly known as "The Cedars" and now known as "North Wales" which was conveyed by Mrs. Jeannie L. Bisland to Earl W. Payne on April 1, 1938, by deed in Deed Book 4-I, at page 210 of the deed records of Jefferson County, Mississippi, and which property is described in said deed as follows:

All that certain tract of land, formerly the Bevins property, known as "The Cedars" situated at or near Church Hill in the County of Jefferson, State of Mississippi, containing one hundred and twenty (120) acres of land, more or less, and bounded as follows: On the North by lands of Mrs. Maria L. Shields, on the East by the Washington and Church Hill Road, on the South by "Auburn Hall" Plantation formerly of Johnston and on the west by "Wyolah" Plantation of the estate of Reddy and by lands of Mrs. Maria L. Shields.

UNITED STATES DEPARTMENT OF THE INTERIOR NATIONAL PARK SERVICE

NATIONAL REGISTER OF HISTORIC PLACES INVENTORY -- NOMINATION FORM



	2	10	2
CONTINUATION SHEET		ITEM NUMBER	PAGE


10. Verbal Boundary Description (cont'd)

SAVING AND EXCEPTING from the above described property a tract of land containing 1.9 acres, more or less, located on the easterly side of Mississippi Highway 553 and shown on a plat of survey made by Richard T. Logan, P.E., dated October 29, 1976, recorded in Deed Book 5-X, Page 176, Jefferson County, Mississippi.

ALSO SAVING AND EXCEPTING from the property hereinabove described all oil, gas and other minerals lying in, on or under same. The property hereinabove described is the same property conveyed by Thomas J. O'Quinn, Jr., et ux, to H. Hal Garner and H.C. Hawkins by deed dated January 13, 1977, recorded in Deed Book 5-X, Page 209, of the records of Jefferson County, Mississippi.

There is also hereby SAVED, EXCEPTED, and RESERVED unto the Grantors herein all of that part and portion of the above described property containing 19.7 acres, more or less, and more particularly described as follows:

Beginning at the most Southwesterly corner of Cedars Plantation for 1650 feet, more or less, to the East Right-of-Way of public road known as Wyolah Road,; thence follow East Right-of-Way of said Road in a Northeasterly direction for 220 feet, more or less, to a point where the Northwesterly line of Cedars Plantation intersects said East Right-of-Way of Wyolah Road; thence follow Northwest property line of Cedars Plantation in a Northeasterly direction for 300 feet, more or less, to a large bayou or creek that runs South-Southeast through Cedars Plantation; thence follow said bayou in a Southerly direction for 2600 feet, more or less, to a point where said bayou intersects the Southerly line of Cedars Plantation; thence follow said Southerly property line of Cedars Plantation in a Southwesterly direction for 610 feet, more or less, to the Southwesterly corner of Cedars Plantation and returning to point of beginning."



- Church Hill, Jefferson County, Mississippi Jack A. Gold
- November, 1978
- Mississippi Department of Archives and History South and west (rear) elevations: view to the northeast. FEB 1 4 1979 MAR 28 1979 Photo 2 of 5



- Church Hill, Jefferson County, Mississippi Jack A. Gold
- November, 1978
- Mississippi Department of Archives and History West (rear) elevation; view to the east. Photo 3 of 5



- Church Hill, Jefferson County, Mississippi Jack A. Gold
- JACK A. GOID
- November, 1978
- Mississippi Department of Archives and History Mantelpiece in north parlor of front section;
- view to the north. Photo 4 of 5 MAR 28 1979



- CEDAR GROVE PLACE
- Church Hill, Jefferson County, Mississippi
- Jack A. Gold
- November, 1978
- Mississippi Department of Archives and History Stable; view to the north.

FEB 1 4 1979 MAR 28 1979

Photo 5 of 5



- Church Hill, Jefferson County, Mississippi Jack A. Gold
- November, 1978
- Mississippi Department of Archives and History Facade (east elevation); view to the northwest. Photo 1 of 5

FEB 1 4 1979MAR 28 1979