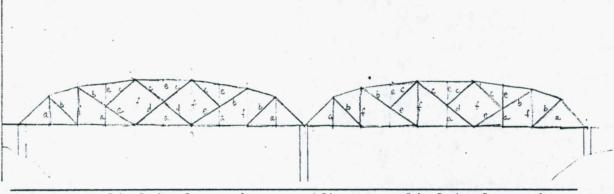
MISSISSIPPI HISTORIC BRIDGE SURVEY

1.	Name of Bridge:Rockport Bridge
2.	Location
	Code <u>029/127</u> County <u>Copiah/Simpson</u> USGS Quadrangle <u>Georgetown</u> Town/vicinity <u>Georgetown vicinity</u> UTM coordinates: Zone <u>15</u> Easting <u>770620</u> Northing <u>3520625</u> Acreage <u>less than one</u> Owner <u>Copiah/Simpson counties</u> Verbal boundary description: Includes the 18.5 by 400 ft. bridge spanning the Pearl River on the county road east of Rockport in Section 31, Township 10 North, Range 2 East. State/counties for properties overlapping state or county lines: State: Mississippi Code: 28 County: Copiah Code: 029 State: Mississippi Code: 28 County: Simpson Code: 127
з.	Description
	Number of spans 2 Length overall 400 ft. (122 m) Span types: (1) Pennsylvania through truss length 200 ft. (61 m) (2) Pennsylvania through truss length 200 ft. (61 m) (3) length Truss span components:
	Top chords 2 channel beams and 1 plate
	End posts 2 channel beams and 1 plate
	Bottom chords 3 eye-bars (1 cylindrical and 2 rectilinear) Hip verticals see diagram
	Intermediate posts see diagram
	Diagonals see diagram
	Counters
	Connectionspins Piersconcrete-filled metal caissons Abutments Conditiongood. recently re-painted and re-decked
	Date of construction 1910 Builder Source Bridge plaque
4.	Location of Legal Description Courthouse, Office of the Chancery Clerk Registry of Deeds, etc.: Copiah/Simpson County Courthouse Street & Number: Courthouse Square/Courthouse Square City, Town: Hazlehurst/Mendenhall State: Mississippi



- (a) 3 cylindrical eye-bars
- (d) 1 cylindrical eye-bar
- (b) 2 rectilinear eye-bars
- (e) 2 angle bars laced together
- (c) 2 cylindrical eye-bars (f) 2 channel beams laced together
- (4) Significance

Level	of	significance:					
Loca	al	;	State	x	_;	National	1

Statement of significance:

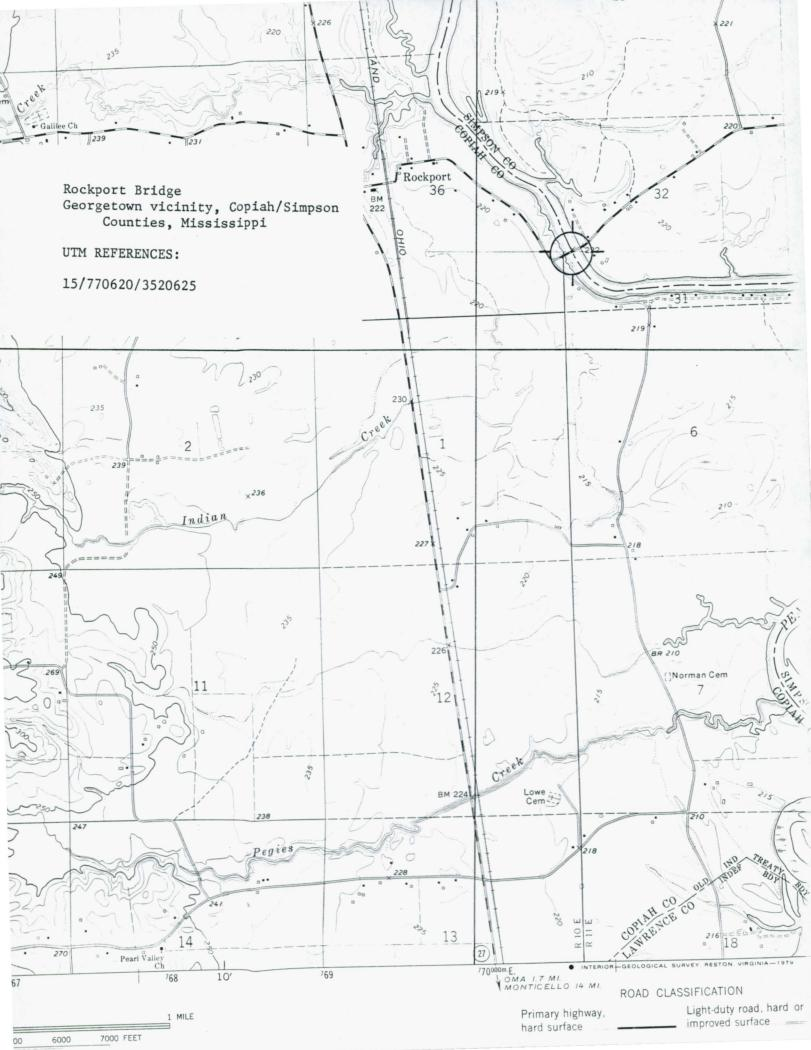
This bridge consists of two Pennsylvania through truss spans. It is significant in that it is a representative example of this type of truss bridge which is to say that it embodies "the distinctive characteristics of a type, period, or method of construction."


(5) Form prepared by:

Jack D. Elliott, Jr.
Historical Archaeologist
Division of Historic Preservation
Mississippi Department of Archives and History
P.O. Box 571
Jackson, Mississippi 39205

029-GEO-4502-X-DL Rockport Bridge Copiah and Simpson Counties

Rockport Bridge (not extant), over Pearl River, near Rockport, Georgetown vicinity, Copiah and Simpson Counties (also numbered as 127-PIN-6108-NR-DUPL) (1910). Two spans, both Pennsylvania through truss. The bridge collapsed in February 1999 when a log truck tried to cross it. Designated a Mississippi Landmark on 4 August 1987. It had been listed on the National Register on 16 November 1988 as part of the Historic Bridges of Mississippi thematic group, but was delisted on 15 December 1999. [photos 1694:1-14,16-22]





Rockport Bridge Copiah/Simpson Counties, Vicinity of Georgetown, Mississippi Jack D. Elliott, Jr.

Mississippi Department of Archives & History
January 24, 1986
View to North

No. 11 of 35